

Project Report

Author-formatted document posted on 08/11/2023 Published in a RIO article collection by decision of the collection editors.

DOI: https://doi.org/10.3897/arphapreprints.e115381

D1.1 BESTMAP website and web-based within-project communication system

🝺 Pavel Stoev, Anna Sapundzhieva, 匝 Teodor Georgiev, Margarita Grudova, Guy Ziv, Jodi Gunning

Ref. Ares(2019)7623919 - 11/12/2019



BESTMAP website and web-based within-project communication system

Deliverable D1.1

19 November 2019

Pavel Stoev, Anna Sapundzhieva, Teodor Georgiev, Margarita Grudova

Pensoft Publishers

Guy Ziv, Jodi Gunning

University of Leeds

BESTMAP

Behavioural, Ecological and Socio-economic Tools for Modelling Agricultural Policy



This project receives funding from the European Union's Horizon 2020 research and innovation programme under grant agreement No 817501.

D1.1: BESTMAP website

Prepared under contract from the European Commission

Grant agreement No. 817501 EU Horizon 2020 Research and Innovation action

Project acronym: Project full title:	BESTMAP Behavioural, Ecological and Socio-economic Tools for Modelling Agricultural Policy	
Start of the project: Duration: Project coordinator:	September 2019 48 months Dr. Guy Ziv School of Geography, University of Leeds, UK http://bestmap.eu/	
Deliverable title:	BESTMAP website and web-based within-project communication system	
Deliverable n°:	D1.1	
Nature of the deliverable	: Other	
Dissemination level:	Public	
WP responsible:	WP1	
Lead beneficiary:	PENSOFT	
Citation:	Stoev, P., Sapundzhieva, A., Georgiev, T., Grudova, M., Ziv, G., Gunning, J. (2019). <i>BESTMAP website and</i> <i>web-based within-project communication system</i> .	

Web-based within-project communication system. Deliverable D1.1 EU Horizon 2020 BESTMAP Project, Grant agreement No. 817501.

Due date of deliverable: Month n°3 Actual submission date: Month n°4

Deliverable status:

Version	Status	Date	Author(s)
1.0	Final	11 Dec 2019	Pavel Stoev, Anna Sapundzhieva, Teodor Georgiev, Margarita Grudova, Pensoft Guy Ziv, Jodi Gunning University of Leeds

3 | Page

The content of this deliverable does not necessarily reflect the official opinions of the European Commission or other institutions of the European Union.

= ARPHA Preprints Author-formatted document posted on 08/11/2023. DOI: https://doi.org/10.3897/arphapreprints.e115381

4 | Page

D1.1: BESTMAP website

Table of contents

Pref	face 4		
Sun	Immary		
1.	Purpose		
2.	Design	4	
3.	Content	5	
3.1.	Homepage	5	
3.2.	About page	7	
3.3.	Partners page	7	
3.4.	News page	7	
3.5.	Events page	8	
3.6.	. Media Center 8		
3.7.	2. Library 9		
3.8.	. Contact		
4.	Within-project communication system 9		
5.	Maintenance 9		

5 | Page

• Preface

To promote and disseminate the BESTMAP research across stakeholders and the general public, and to raise awareness of the project findings, BESTMAP launched a website at the initial phase of the project.

This report describes in detail the purpose, creation process and content of the BESTMAP website – the project's key tool for successful dissemination, communication and knowledge transfer. The deliverable also describes the current and future implementation and maintenance of the website.

• Summary

As a foundation of the future effective communication activities, a sound set of working dissemination tools and materials is crucial to be established within the first months of the project. Accordingly, the project external website (<u>www.bestmap.eu</u>) was developed in the first three months of the project to form the backbone of BESTMAP's public visibility. Comprising of structured textual and multimedia content, the website emerges as a platform for distribution of all types of project-related information, from project description over to news items, events, outcomes and promotional materials.

Additionally, a within-project communication system was established to ensure accessibility for all consortium members, guarantee GDPR compliance, manage version control of documents and to facilitate collaboration.

To monitor and continuously improve the website performance, the website statistics (e.g., visitors, impressions etc.) will be monitored and used for enhancement of the project content and structure.

The longer-term impact of the project's results will be secured by maintaining the website for a minimum of 5 years after the closure of the project.

D1.1: BESTMAP website

1. Purpose

The BESTMAP public website (<u>www.bestmap.eu</u>) was developed to act as an information hub about the project's aims, goals, beneficiaries, activities and results. The website serves as a prime public dissemination tool making the project deliverables and published materials available to the wider public. The events organized by BESTMAP or of relevance to the project are also announced through the website and reflected in a dedicated news section.

To establish a communication hub between the consortium members, the project uses the communication tool G-Suite for Education. This suite of tools from Google will facilitate communication and collaboration between members, whilst providing a secure internal repository for documents which is GDPR compliant.

2. Design

The BESTMAP website design is aligned with the overall project branding, including fonts, colours and icons, matching the style of the project logo and promotional materials. BESTMAP.eu has an easy-to-navigate layout with an interactive and user-friendly design, aiming to attract as many visitors as possible and retain them for as long as possible. The website design introduces to the project topic from the very beginning and puts a strong emphasis on it at every stage of the user visit. By means of a header image, the BESTMAP logo and acronym are present on every web page.

3. Content

The website comprises of separate information pages with all necessary background information, news, events, publications, contact details, etc. It is regularly updated to keep the audience informed and ensure continued interest of already attracted visitors.

To facilitate navigation to all pages on the website, there is a navigation bar at the top, which provides a link to the key sections.

3.1. Homepage

The BESTMAP homepage (Fig. 1) gives an overview of the core of the project and is used to provide linkage to other pages on the website. It displays up to three highlights, specially selected noteworthy items from the website content, which can be seen by each visitor upon entering BESTMAP.eu.

The user can also find an embedded Twitter feed, which caters for engagement of users on the project's Twitter channel.

7 | Page

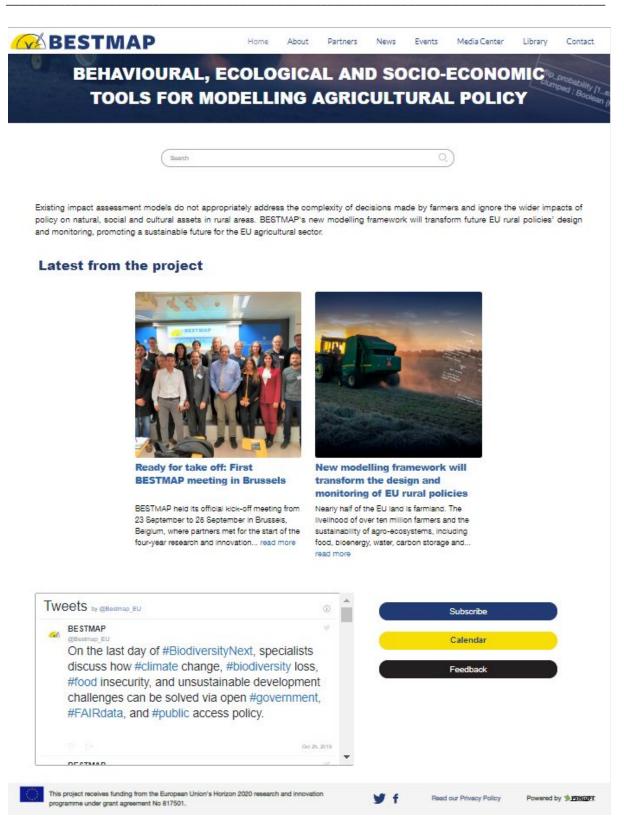


Figure 1: BESTMAP.eu homepage

The newsletter subscription form placed on the website increases the project outreach, as visitors have the opportunity to sign up for the project's annual newsletter.

D1.1: BESTMAP website

The footer of the homepage provides direct links to the BESTMAP social networks profiles in Facebook and Twitter, as well as a link to the project's privacy policy.

3.2. About page

The BESTMAP.eu About page contains detailed information about the project objectives, case study areas, as well as structure. The latter includes the different work packages with their leaders and objectives.

3.3. Partners page

The Partners page (Fig. 2) consists of an interactive European map, where partner countries are made visible through colours, which can be clicked upon mouse hover.

Consortium

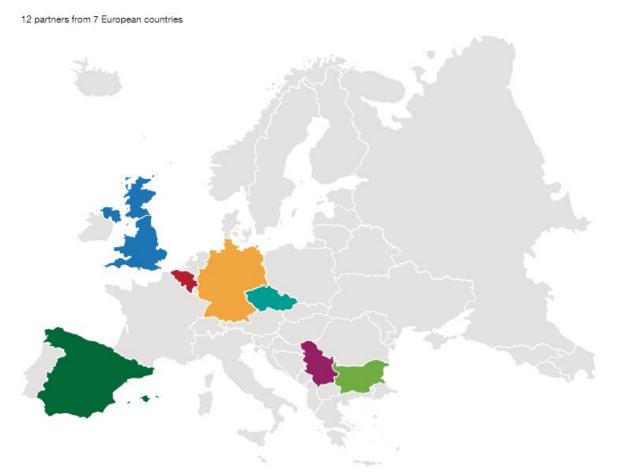


Figure 2: BESTMAP.eu interactive map with partners

Whenever a particular country is selected, a list of all local partners and their short description is shown. This enables the user to easily get to know all project beneficiaries.

3.4. News page

The BESTMAP News page is key for the dissemination of important happenings, such as events and interviews, scientific progress and more. This page enables users to learn about the BESTMAP activities from the very beginning of the project lifetime.

With the option to directly share news items on the project's Twitter and Facebook accounts, the chances of popularising project-related news increases.

3.5. Events page

The Events page consists of project-organised and project-related events, which aim at firstly, increasing the visibility of project-organised conferences and meetings, and secondly, of events which BESTMAP will take part in or are relevant to the project.

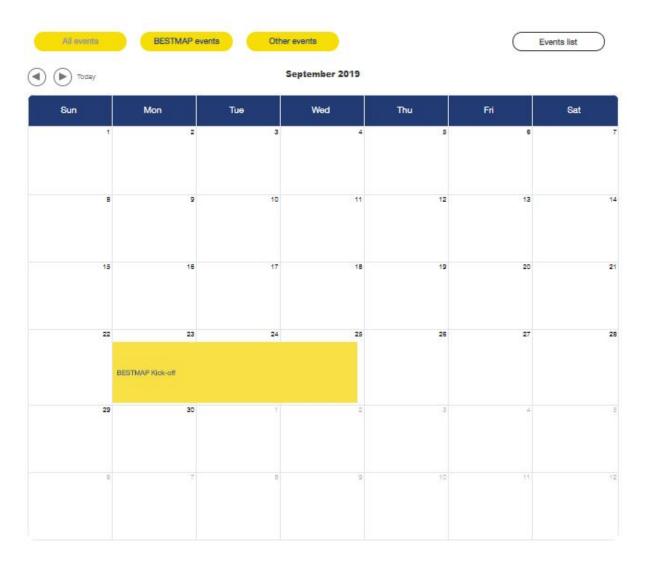


Figure 3: Events in the BESTMAP.eu calendar

= ARPHA Preprints Author-formatted document posted on 08/11/2023. DOI: https://doi.org/10.3897/arphapreprints.e115381

10 | Page

D1.1: BESTMAP website

3.6. Media Center

The Media Center on the website is the place where all BESTMAP promotional materials are stored and available for download. These are:

- the project logo
- flyers, brochures, posters
- presentation templates
- press releases

The Media Center is useful for all visitors, including project partners, stakeholders from policy and science, the general public as well as journalists interested in the project.

3.7. Library

The project Library contains the deliverables as well as all scientific publications resulting from BESTMAP. To ease the usability, the content of this page can be sorted by different criteria, such as Title, User, Author, Year, DOI/URL and Type.

3.8. Contact

The Contact page provides the detailed contacts of the project coordinator, deputy coordinator and project manager.

4. Within-project communication system

o 4.1 G-Suite

BESTMAP have set up an account with G-Suite for Education for managing internal communication on the project. The licence is held by the University of Leeds and a BESTMAP organisational unit has been created with project coordinator and project managers as administrators.

G-suite is a set of cloud computing, productivity and collaboration tools, software and products developed by Google, free of charge to educational institutions, which includes the following tools;

Function	Tools	Relevant to BESTMAP
Communication	Gmail, Hangouts, Calendar, Currents	Gmail, Calendar, Hangouts
Storage	Drive	Drive

11 | Page

Productivity & Collaboration	Docs, Sheets, Slides, Keep, Forms, Sites	Docs, Sheets, Slides, Forms, Keep
Collaboration in meetings (Interactive Whiteboard)	Jamboard	
Managing users and services	Admin panel, Vault	Admin panel
App development	App Maker	

Figure 4. Table showing which tools in G-Suite will be utilised by the project.

o 4.2 Drive for storage

The internal repository for BESTMAP will be within the Drive tool of the G-Suite. This is organised into the following folders;

Folder title	Contents
Case Study Data	Contains a sub-folder per case study for data collected via the interviews.
Case Studies Documents	Contains a sub-folder per case study for documents plus folder for minutes of the Case Studies group meetings.
Communication & Dissemination Events	Details of C&D activity including communications with the other RUR-04 projects.
Consortium Coordination Team	Minutes of the Coordination Team meetings.
Deliverables	Working drafts plus final versions of deliverables submitted via the Participants Portal.
Discussion Papers	Documents for discussion at central project meetings such as the kick-off meeting.
Events	Minutes and outputs of central project events such as the kick-off meeting.
General Assembly	Minutes of the General Assembly sessions including votes.

D1.1: BESTMAP website

GIS	Geographic Information System data including spatial information from Case Studies and EU wide data
Interviews	Documents such as the questionnaire, informed consent forms and minutes of meetings of the Interviews group.
Legal Documents	Grant Agreement, consortium agreement.
Milestones	Working drafts plus final versions of milestones submitted via the Participants Portal.
Templates	Deliverable and milestone templates, presentation and letterhead templates.

Figure 5. Google Drive directory structure

o 4.3 Google Groups

To manage internal communication, a number of Google groups have been set up. Google Groups is a service that provides private discussion groups and a group email address which takes the place of a mailing list. This allows approved users to conduct and access threaded discussions either online or by email and archives all communication in the group.

The group names and email addresses were disseminated via the Kick-off meeting minutes and project partners were asked to sign up to all groups relevant to them. The membership of each group is managed by the project manager and project coordinator.

Please see the current Google Groups below;

Торіс	Email address xxx@googlegroups.com	Visit web page to join
ABMs	bestmap_abm	https://groups.google.com/d/forum/bestmap_abm
Policy narratives	bestmap_policy	https://groups.google.com/d/forum/bestmap_policy
Interviews	bestmap_interviews	https://groups.google.com/d/forum/bestmap_interviews
Biophysical / socio-econo mic modelling	bestmap_modelling	https://groups.google.com/d/forum/bestmap_modelling

13 | Page

Co-design	bestmap_codesign	https://groups.google.com/d/forum/bestmap_codesign
Data/ modelling architecture	bestmap_architecture	https://groups.google.com/d/forum/bestmap_architectur e
FSAs	bestmap_fsa	https://groups.google.com/d/forum/bestmap_fsa
Case studies	bestmap_cs	https://groups.google.com/d/forum/bestmap_cs
ССТ	bestmap_cct	by invitation

Figure 6. List of Google Groups in BESTMAP

G-Suite information security is compliant with GDPR.

Google states here <u>https://cloud.google.com/security/gdpr/</u> 'While the GDPR is directly applicable to cloud service providers regardless of their contractual commitments in this regard, we have evolved our terms to reflect the GDPR. Our GDPR-updated terms notably reflect the provisions of Article 28 of the GDPR governing the use of a data processor by a cloud customer.'

5. Maintenance

To monitor and continuously improve the website performance, BESTMAP.eu will be registered in Google Analytics. In this way, a digital analysis will be performed on a regular basis and used for enhancement of the project content and structure.

The longer-term impact of the project's results will be secured by maintaining the website for a minimum of 5 years after the closure of the project.

Although the licence for the G-Suite for Education is held by the University of Leeds, the university's I.T. department does not support it. As such, a maintenance contract has been set up with Getech Ltd. to provide I.T. support for BESTMAP's use of G-Suite.